Appendices




Appendix A

Portland Neighborhood Assessment - Composite Snapshot

AIA Charrette

Neighborhood Snapshot



Jerry E. Abramson Mayor

Louisville Metro Council

2005

Portland

Neighborhood Snapshot

The Portland neighborhood is located in the northwest corner of Louisville and is adjacent to the downtown business district.

The boundaries for Portland are generally the Ohio River on the Watterson Expressway, I-264, and West Bank Street on the west. north, 9th Street on the east, Market Street on the south and the

Surrounding neighborhoods are Russell to the south and Shawnee along the western boundary.





Museum ortland







Neighborhood Highlights

- Neighborhood size 2.02 square miles
- Metro Council District, Councilpersons # 5, Cheri Bryant Hamilton and #1, Leonard Watkins
- Civic Groups Portland NOW, Inc., Portland Museum, Portland Business Association, Portland Planning Task Force Adjacent Neighborhood Schools - Western Middle, Atkinson and Portland Elementary, Portland Christian School
- TARC Bus routes #12, 15, 22, 27, 43, 46, 69, 73, 99
- Distance from Metro Louisville Central Business District 1.5 to 3 miles
- History In 1811, 3000 acres were surveyed as Portland. Early settlers came to Portland from France in the early unineteenth century. In the 1830's Portland attracted many Irish settlers due to the potato famine. The first charter of Portland was in 1834 by the Kentucky legislature. Annexation with Louisville occurred in 1837 and independence again in 1842. In 1832 Portland voters agreed to annexation with Louisville once again. The 1937 and 1945 floods devastated Portland. Although a floodwall and interstate highway now separate Portland from its river bank, its history is rich with waterfront ties.



lighborhoods, 40) S. First Street, Louisvalle, KY 40202 (502) 574-3380.
et, 333 Curhre Green, Saire 412, Louisville, KY 40202 (502) 589-0343.
hoods, 334. E. Broadway, Louisville, KY 40204 (502) 583-2822. ext. 251

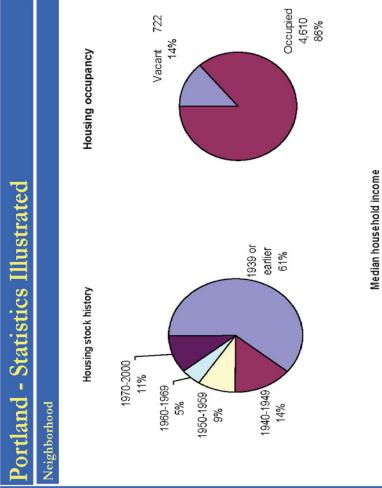


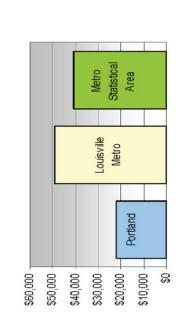
Portland- Facts and Statistics at a Glance

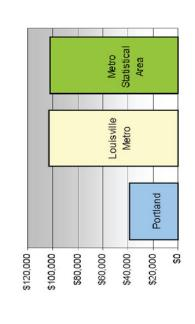
			Modern Mentinger Among
	Fortland	Louisville Metro	Meno Statistical Area
Total population	12,979	693,604	1,025,598
Race			
White	9,479 (73%)	563.462 (77.3%)	849.362 (82.8 %)
Black		-	
American Indian			2,633 (0,3%)
Asian	-	-	-
Other reece	-	-	
Turo or more reces		/	/
WO OF HIGH PACE		-	
School enrollment			
Elementary/Middle (1-8)	1954	77.351	116,361
High School (9-12)	719	37,969	56,902
		,	40
Commuting to work	4081	329,091	492,821
Car, truck, alone	3108 (76%)	265,977 (80.8 %)	404,166 (82.0 %)
Carpool	935 (23 %)	36.332 (11.0%)	53.769 (10.9%)
Dublic transportation	-		
W.n.	1	-	-
walk	-	-	-
Dicycle	24 (0 %)	-	-
Work at home	-	(2,7%)	11,58/ (2.4%)
Occupation	3930	334 938	501.258
Ment seefend	C2C / 44.0/ /	110 477 733 08/1	
Mgmt, protessional	21.5		
service occupations	-		
Sales and othce	967 (25%)		
Construction, etc.	494 (13%)	28,105 (8.4%)	46,067 (9.2 %)
Production	1,120 (28%)	52,620 (15.7%)	88,144 (17.6%)
and transportation			
Median household income	\$ 21 998	\$ 49 161	\$ 40.821
(m 1999 dollars)		1	
Powerty Status	4315 (33.0%)	84 143 (19 10%)	109 575 (10.7%)
count of the country	(0) 00) 000		(67, 1:04) (105,04
Housing Highlights			
	Postland	Louisville Metro	Matro Statistical Area*
Tariff and	C 227	20E 02E	420 225
Total nousing units		303,633	
Occupied housing units		28/3012 (95.8%)	412,050 (94.0%)
Vacant housing units	722 (13%)	18,823 (6.2%)	26,185 (6.0%)
Median home value	\$ 38,608	\$ 103,000	\$ 102,300
		And to the contract of	100000000000000000000000000000000000000
Owner-occupied	2,410 (52%)	186,358 (65.0 %)	282,466 (68.6 %)
Kenter-occupied	2,200 (48 %)	100,054 (35.0 %)	129,584 (51.4%)
Von denoting built			
1005 2000	1	18	12 107 / 0 0 0//
1990 - 1994	36 (0.04%)	16.065 (5.3%)	20,527 (6,8%)
1000 - 1000		-	
1980 - 1989	-		
1970 - 1979	-	53,928 (17.6%)	81,702 (18.6%)
1960 - 1969	275 (.05%)	56,326 (18.4%)	72,875 (16.6%)
1950 - 1959	476 (.09 %)	54,813 (17.9%)	68,367 (15.6%)
1940 - 1949	761 (14 %)	28,392 (9.3%)	36,608 (8.4%)
1939 or earlier	3245 (61%)	46,670 (15.3%)	60,635 (13.8%)

"Geographic and population area of Jefferson County

Source: U.S. Census Bureau 2000 Census http://factfinder.census.gov/ and its surrounding counties.







Median home value

Source: U.S. Census Bureau 2000 Census http://factfinder.census.gov/

0

Results Survey Portland-

Survey Highlights

The following results highlight responses from 203 residents who participated in the Neighborhood Assessment Survey. Of the survey participants, 23.1% have lived in the Portland

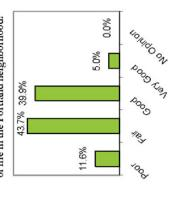
neighborhood for 1-4 years, 18.3% for 5-15 years and 58.5% for more than 15 years.

Participants ranged from 20 to more than 70 years of age.

You most strongly disagree with the following

statements:

Overall, how would you rate the quality of life in the Portland neighborhood?



There are no illegal activities (such as drug dealing, prostitution, gang activities) taking place in my neighborhood

There are no vacant or abandoned buildings in my neighborhood. ri

My neighborhood's streets are kept clean and are wellmaintained. 3

neighborhood problem or to organize a neighborhood im-My neighbors and I have met to do something about a provement project.

The following are the top three reasons you continue to

live in your neighborhood:

The housing in this neighborhood is affordable. It is close to where I work.

I have easy access to grocery stores and other retail services.

make you consider moving away from your neighbor-The following are the top three reasons that might pood:

I don't feel safe here.

If someone on the street asked me for directions, I

would stop and help.

I feel at home in my neighborhood.

-i 01

You most strongly agree with the following

statements:

The neighborhood is dirty and unattractive.

Rent or housing costs are too high

would provide some small immediate help, such as a ride to the doctor's office or loaning me \$10.00.

If I really needed them to, one of my neighbors

0

I can recognize most of the people who live in the

neighborhood.

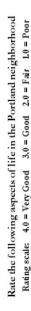
4.

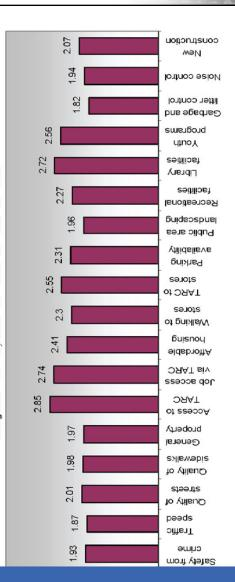
You would regularly use the following new establishments added to your neighborhood:

Grocery Store

Sit Down Restaurant

Coffee shop or Cafe





For a complete copy of the survey results, contact the Louisville Metro Department of Neighborhoods at 574-3380.



Portland Neighborhood Plan Public Open House Portland Community Center, June 19th, 2007





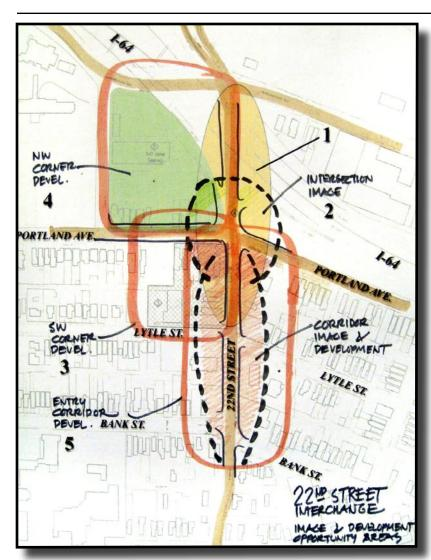
AIA - Central Kentucky Chapter Portland Neighborhood Charrette

excerpt from the AIA - CKC web site: As part of the national AIA 150 celebration. the Central Kentcky Chapter is conducting a multi-phase effort that will provide the residents of the Portland neighborhood assistance in visualizing their neighborhood development plan. This design assistance will provide the neighborhood the tools and resources to achieve their goal of inner-city revitalization, such as:

- 1. Help the neighborhood develop the plans and ides thay they have spent the past year outlining.
- 2. Have the neighborhood maintain ownership of the plan, while encouraging them to thing big and make long term goals.
- 3. Offer development recommendations and feedback on under-utilized property.

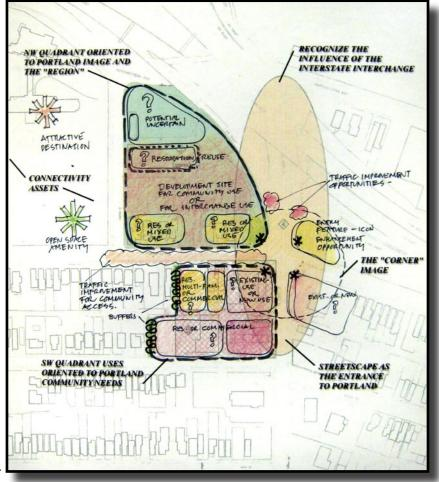
The images on this and the following pages are of some of the work generated so far by the AIA team and residents during the Fall of 2006 and Spring 2007.

See the AIA-CKC web site at aia-ckc.org for more information.

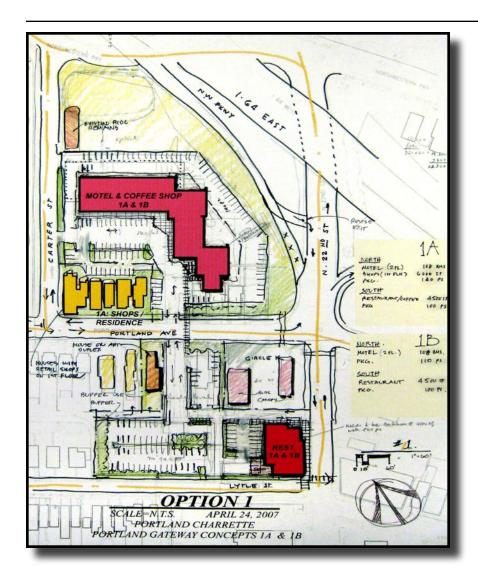


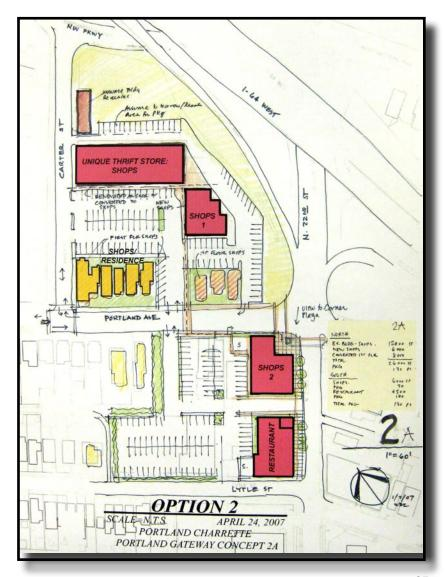
Initial concept diagram of Opportunity Areas at 22nd Street gateway.

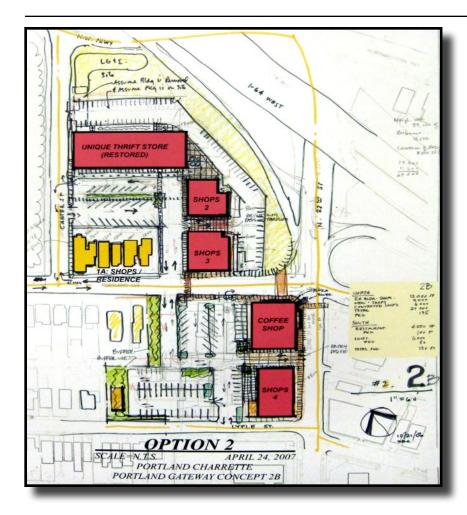
The work and conceptual ideas illustrated here are part of an effort to investigate options for creating an appropriate and vibrant mixeduse redevelopment scheme and neighborhood "gateway" in the area of 22nd Street and Portland Avenue.

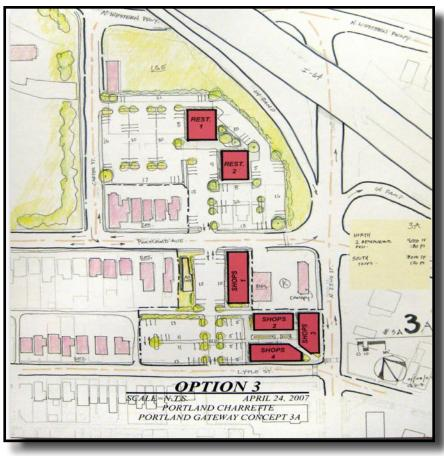


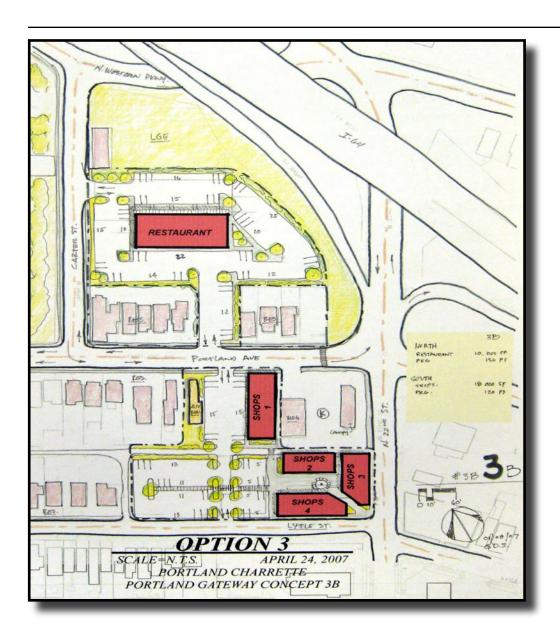
Refined Opportunity Areas diagram.











On the evening of June 19, 2007 residents of the Portland neighborhood were able to review the draft Neighborhood Plan and the latest versions of the AIA-CKC Charrett documents, ideas and sketches.

The AIA charrette team is dedicated to continuing their involvement with the Portland neighborhood throughout 2007 and 2008. Their efforts will include monitoring the progress of the plan and advising and assisting in possible implementation of significant plan components.







Bird's-eye view of development concept for 22nd Street & Portland Avenue intersection/gateway.

(based on Option 2B, above)

Acknowledgements



Thanks to the Staffs of the following neighborhood organizations for providing support and meeting space throughout the Portland Neighborhood planning process:

Portland Museum

Portland Promise Center

Portland Community Center