

THE UNTOLD HISTORY OF THE VALLEY OF THE DRUMS, EPA SUPERFUND SITE



Presenter: Sam Satterly, MS

Community Knowledge Exchange Session

April 5, 2024

WELCOME!

Introductions

THE VALLEY OF THE DRUMS EPA SUPERFUND

- A. L. Taylor Superfund Site
- Used as an uncontrolled and unregulated chemical waste site
- Activities at the site predate the formation of the EPA
- 17,051 drums were found on the SURFACE
- 142 different chemical compounds



EPA Press Release, September 1981





THE VALLEY OF THE DRUMS

- Location of EPA led Superfund cleanup
- Served as part of the impetus for establishing the Superfund program

Fire lasting over a week occurred at the Site	November 1967
KDEP responded to reports of fire and identified the Site as a waste	December 1967
disposal site for the first time	
KDEP first documented release of hazardous substances	1975
EPA responded to releases of oil and hazardous substances at the Site and	January 1979
began emergency response actions	
Potentially Responsible Parties (PRPs) performed voluntary	1980
cleanup actions	
EPA conducted site investigation and began another emergency	1981
removal actions	
EPA completed all emergency response and removal actions	1981
EPA began the Site's remedial investigation/feasibility study (RI/FS).	September 30, 1981
EPA proposed the Site for listing on the National Priorities List (NPL)	December 30, 1982
EPA finalized the Site on the NPL	September 8, 1983
EPA began the Site's remedial design	May 30, 1986
EPA completed the Site's Remedial Investigation /FS	June 18, 1986
EPA signed the Site's Record of Decision (ROD)	
EPA began remedial action	April 20, 1987
EPA completed remedial design	September 30, 1987
EPA and KDEP signed a Superfund State Contract for O&M activities	July 19, 1989
Site achieved EPA Construction Complete designation	August 10, 1990
EPA issued the Site's Close-Out Report	7.3
EPA and PRPs signed Consent Decree (CD)	October 30, 1991
EPA signed first FYR	July 16, 1992
EPA issued notice of intent to delete the Site from the NPL	March 8, 1996
EPA deleted the Site from the NPL	May 17. 1996
EPA signed second FYR	March 6, 1998
EPA signed third FYR	March 28, 2003
EPA discovered hardened paint sludge and drum carcasses in Wilson Creek	December 2007
EPA signed fourth FYR	June 26, 2008
EPA approved KDEP's use of O&M funds for further investigations of	July 2009
Wilson Creek	5555 E555
KDEP began investigations of Wilson Creek	2010
EPA signed fifth FYR	September 26, 2013
KDEP completed investigations of Wilson Creek and cleaned up paint	March 2017
waste and drum carcasses	3,500,000,000,000,000
EPA signed fifth FYR	September 26, 2018
Site Title Search	May 2018

EPA Site Chronology

 Public Health representatives visited the site on December 8, 1967

"Industrial waste was laying over a large area and not covered. The waste was from more than one day of operation." – Holland, 1967

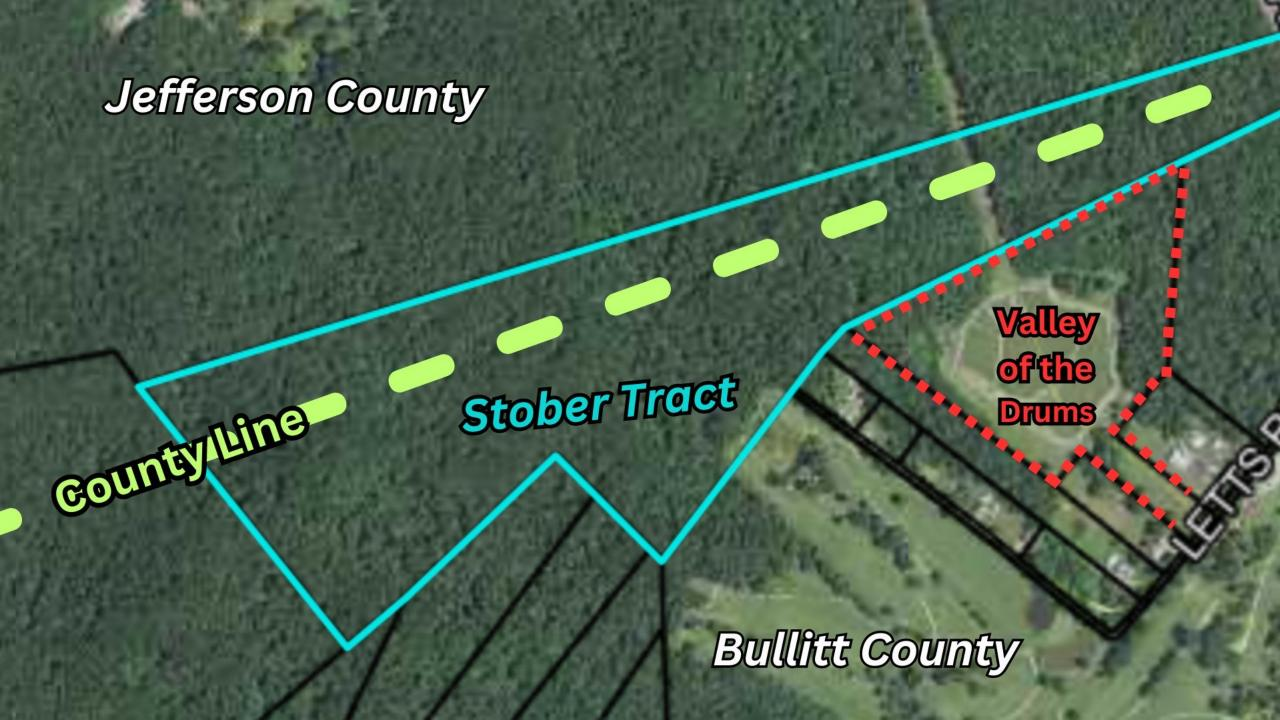
VALLEY OF THE DRUMS // GULLY OF THE DRUMS

A. L. Taylor aka Valley of the Drums property line



George & Vera Stober property line





Mr. Charlie Vettiner Superintendent Jefferson County Playground & Regrestion Board P. O. Box 36 Jeffersontown, Kentucky

Ros Proposed Landfill-Jefferson County Porest

Dear Charlie:

You will recall our recent conversation regarding the request of a Mr. Taylor regarding the lease of a partice of the Jefferson County Forest at South Park Road for a possible landfill site.

question is whether you would want this land to remain in its present state so that it would be used for passive type regreation or whether you would desire it cleared and leveled so that it might be used for some active type of regreation. After this question has been answered them it would appear that Mr. Taylor's request for lease of this preparty could be considered. As I also indicated to you I have been studying the possibility of some type of waste disposal program to be entered into by Jefferson County which could possibly make available some additional park land. After you have had an opportunity to study this matter, I would appreciate hearing from you.

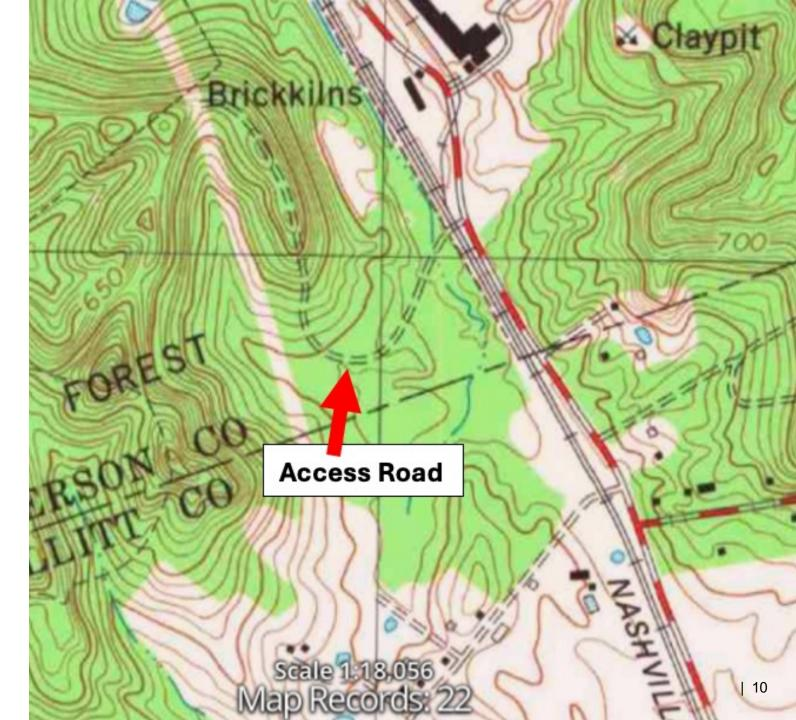
Very truly yours

Samule R. Lee Director of Wests

In early 1966, **Jefferson County** was in negotiations with Mr. Taylor to lease a portion of **Jefferson (County) Memorial Forest to** be used as a municipal landfill.

"We will agree to build an access road to the property and we will build it at our expense. We will further agree that Jefferson County may dump land fill there at no expense."

--Mr. Taylor's lease offer

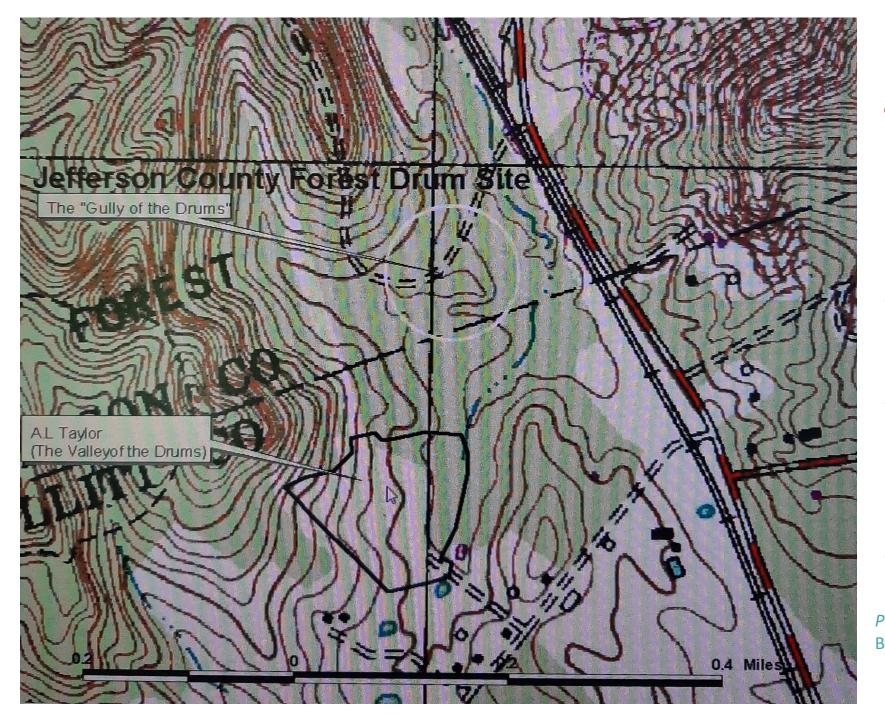






ACCESS ROAD & MUNICIPAL DUMP SITE

Shield Environmental Associates, Inc. (2011 October). Site Investigation Report: Jefferson Memorial Forest Drum Site.



In late 1966, **Jefferson County** mistakenly asserted ownership over the Stober property, stating that by using the access road the Stober's had been trespassing.

Preliminary Assessment: Jefferson Forest Drum Site. B&V Waste Science and Technology Corp., 1994

JANUARY 1967

GEORGE P. STOBER AND VERA Z. STOBER

-VS-

JEFFERSON COUNTY

- Second Count III: "Defendants w/out authority, permission, or consent placed or caused to be placed upon the said property large amounts of trash, debris, dead animals, crushed rock, gravel and other similar matérials, the exact amount of which material is unknown."
- Second Count IV: "Prior to placing of such materials... premises was composed of fertile soil of good quality...but that since placing of said materials upon said premises...its value for any purpose has been greatly impaired and reduced."

Fire lasting over a week occurred at the Site	November 1967	
KDEP responded to reports of fire and identified the Site as a waste	December 1967	
disposal site for the first time		
KDEP first documented release of hazardous substances	1975	
EPA responded to releases of oil and hazardous substances at the Site and	January 1979	
began emergency response actions	95	
Potentially Responsible Parties (PRPs) performed voluntary	1980	
cleanup actions		
EPA conducted site investigation and began another emergency	1981	
removal actions		
EPA completed all emergency response and removal actions	1981	
EPA began the Site's remedial investigation/feasibility study (RI/FS).	September 30, 1981	
EPA proposed the Site for listing on the National Priorities List (NPL)	December 30, 1982	
EPA finalized the Site on the NPL	September 8, 1983	
EPA began the Site's remedial design	May 30, 1986	
EPA completed the Site's Remedial Investigation /FS	June 18, 1986	
EPA signed the Site's Record of Decision (ROD)		
EPA began remedial action	April 20, 1987	
EPA completed remedial design	September 30, 1987	
EPA and KDEP signed a Superfund State Contract for O&M activities	July 19, 1989	
Site achieved EPA Construction Complete designation	August 10, 1990	
EPA issued the Site's Close-Out Report	5.3	
EPA and PRPs signed Consent Decree (CD)	October 30, 1991	
EPA signed first FYR	July 16, 1992	
EPA issued notice of intent to delete the Site from the NPL	March 8, 1996	
EPA deleted the Site from the NPL	May 17. 1996	
EPA signed second FYR	March 6, 1998	
EPA signed third FYR	March 28, 2003	
EPA discovered hardened paint sludge and drum carcasses in Wilson Creek	December 2007	
EPA signed fourth FYR	June 26, 2008	
EPA approved KDEP's use of O&M funds for further investigations of	July 2009	
Wilson Creek	•	
KDEP began investigations of Wilson Creek	2010	
EPA signed fifth FYR	September 26, 2013	
KDEP completed investigations of Wilson Creek and cleaned up paint	March 2017	
waste and drum carcasses	333474	
EPA signed fifth FYR	September 26, 2018	
Site Title Search	May 2018	

EPA Site Chronology

 Public Health representatives visited the site on **December 8, 1967**

"A revisit to the site is needed to help plan operation at his new site."

- Holland, 1967

OCTOBER 1968

GEORGE P. STOBER AND VERA Z. STOBER -VS-

JEFFERSON COUNTY SETTLED

- 3. "Jefferson County agree to remove, dispose, or by other appropriate means, clean the debris from the George P. Stober tract and return the tract to as natural condition as possible."
- 4.: "It is further agreed by Jefferson County that this work shall be...completed within six months from the date of this agreement..."

June 1970


The Stober attorney sent a letter to the Jefferson County Fiscal Court stating that the county had failed to clean the waste debris from the Stober tract, and that Jefferson County had once again illegally entered onto the Stober property for the purpose of building a rifle and gunnery range.



JEFFERSON COUNTY DEPARTMENT OF PUBLIC WORKS

PRIEND H. LODGE, P.E

401 FISCAL COUNT BUILDING LOUISVILLE, KENTUCKY 40202 June 12, 1970



Fiscal Court
Jefferson County
Court House
Louisville, Kentucky 40202

RE: County Police Pistol Range South Park Rd. and Jefferson County Forest

I am hereby requesting approval of the Court to rent one self-loading caterpillar pan, and one sheepsfoot roller with tractor to cut approximately 16,000 yards of dirt from the high portion of the range and to make the fill on the lower part of the range. The total cost of the rental of this equipment is not to exceed \$4000.00.

By renting the subject equipment, this work can be completed in approximately two weeks time. With our own equipment it will require approximately two months time. By the same token, this same equipment is critically needed on other projects scheduled for this summer.

Your favorable action in this matter will be appreciated.

Respectfully

Friend H. Lodge, PE / Director of Works

Director

FHL/gs

L. J. HOLLENBACH, III

cc: Mr. Jim Lynch, County Auditor Mr. J. Bruce Miller, County Attorney Colonel Thomas Holsclaw, Chief-Jefferson Co. Police Mr. Walter Swyers, Administrative Assistant Mrs. Augusta Scott, Deputy Clerk-Fiscal Court Office

August 1972

The Stober attorney sent a second letter to the Jefferson County Fiscal Court stating that the county had *still* not upheld the agreed settlement and that as such, the county must reimburse the Stober's for having the work completed themselves .



DEPARTMENT OF PUBLIC WORKS

JEFFERSON COUNTY

FISCAL COURT BLDG.

LOUISVILLE, KENTUCKY

October 19, 1972

SCOTT S. GREGORY, PE DIRECTOR OF WORKS AND COUNTY ENGINEER

Fiscal Court
Jefferson County
Court House
Louisville, Ky. 40202

Re: Jefferson Circuit Court Action No. 106150 George Stober, et al, versus Jefferson County, etc.

Gentlemen:

L. J. HOLLENBACH, III

COUNTY COMMISSIONERS TOM HELM

BOB KIRCHDORFER GLENN McDONALD

The subject lawsuit was settled in September 1968 in favor of the plaintiff. The Court ordered Jefferson County to return Mr. Stober's land, either to the condition it was in prior to illegal entry upon that land or for Mr. Stober to have this work done and the County to pay for it. Since that time no action has been taken by either the County or the plaintiff. The attached correspondence between Mr. Stober's attorney and the Fiscal Court now demands an answer.

It is my recommendation that the \$6,000.00 estimate be paid by Jefferson County, since it would be very difficult at this time for my forces to do the work. I also recommend that you grant permission to this contractor to enter onto Jefferson County land, to reclaim the dirt which is moved from Mr. Stober's land, in order that they can restore this land to its natural condition and that you also grant permission to bury any debris on Jefferson County land which is necessary to clear up this situation.

Respectfully

Scott S. Gregory

Gaps in administrative records make it impossible to say with certainty whether any portion of the settlement against Jefferson County was upheld, though the physical evidence that remains on the former Stober trat would suggest not.



• State first documented release of hazardous substances

1977

Mr. George Stober passed away

1978

Mr. Arthur Taylor passed away

1979



Courier Journal

• EPA responded to releases of oil and hazardous substances at the site

 Jefferson County acquired the Stober tract for expansion of Jefferson Memorial Forest



wildernesslouisville.org

- State representatives visit the Valley of the Drums
- Discovery of the "Gully of the Drums"

40+ drums located in the forest, less than 1,000 feet from the Superfund site boundary



1994 EPA Preliminary Assessment

An internal memorandum from the Federal Superfund Section asserted that it would be "easier to get things done" if the forest site was referred to as "something other than A. L. Taylor".

SITE NAME: A.	Templer Site Co	named Je	Gerson Foll	Dun Site
LOCATION: BC	ERNS, etc.) KH		00	
ID NO. (CERCLIS,	ERNS, etc.) KH	0980500961		
Comments: Point	icaelly may be hot	. Assign E	sample sur	O TAT to
soils.	4- 110	7 - 1	300	
Cho	atic Stevens is	doing seto	mvest. Gat	707
)		

Removal Assessment Evaluation & Eligibility Form United States EPA, Emergency Response & Removal Branch

Emergency Response & Removal Branch determined that the site qualified for low priority removal action, but the chief of the EPA ERRB determined that "the site would be better addressed under the authority of the Commonwealth of Kentucky rather than EPA's."

1994

The EPA completed a Preliminary Assessment for the Jefferson Memorial Forest Drum site, and it was subsequently designated as No Further Remediation Action Planned (NFRAP).



"Archival evidence indicates that the site is related to the A. L. Taylor site."

-- S. Mallette

2006

- State conducted a number of inspections at the forest site
- Alerted the EPA that the site had not been remediated, even though it was on the NFRAP list
- Requested EPA to clean up the site

"As the current property owners, they (Louisville Metro Government) could be a PRP themselves,"

-- S. Mallette



2006 KYNREPC Site Investigation Report

"Inspectors for the EPA have found about four dozen rusted metal drums on land just outside the part of the dump including a portion of Jefferson Memorial Forest...spokesman for Louisville Metro Parks, which manages the Jefferson Memorial Forest, said his office...has been aware of old drums on its property near the Superfund site since the late 1990s."

-- J. Bruggers, Courier Journal, 2008

"Based on the elevated levels of lead and hexavalent chromium in some of the existing waste, and its location in a public forest, Shield anticipates the most protective eventual remedial alternative for this site to be excavation and disposal of the impacted material in an appropriately permitted sanitary landfill." -- Shield Environmental Associates, 2011

2010-2011

State-led investigation of the Gully occurred

 Shield Environmental was contracted to complete the investigation

Preliminary cost estimate was submitted

- State contacted Dow Corning Corporation, naming them as the primary waste generator for the Jefferson Memorial Forest site
- Representatives from Dow Corning visited the site on at least two occasions and submitted a proposal for response actions.

"Based on the limited knowledge of the full extent of buried waste, and its contents, it is not possible to develop a true estimated cost for the remedial effort at this time." -- Shield **Environmental** Associates, 2011



1992 EPA Site Inspection

- A second letter was sent to Dow Corning, which stated that because unknown materials were leaking from the drums, Superfund personnel had determined that there was an "imminent threat to human health and the environment".
- Dow Corning responded stating that since submitting a proposal for potential response actions in 2013, but they had received no response from the state. Dow Corning asserted that they would not assume responsibility for the site

 EPA Region IV requested a title search for the A. L. Taylor/Valley of the Drums site

2020

State abandoned the monitoring wells in Jefferson Memorial Forest

• State published the seventh FYR for the Valley of the Drums



1992 EPA Site Inspection

Under CERCLA liability, Jefferson County is the Potentially Responsible Party (PRP) for the Gully of the Drums because they:

- (a) arranged for the disposal of hazardous waste on site
- (b) selected the site where the hazardous waste was transported to, and
- (c) are the current owners of the site.
 - U.S.C. 42 Chapter 103, CERCLA, § 9607: Liability

AN UNKNOWN AMOUNT A WASTE REMAINS BURIED IN AND AROUND THE VALLEY OF THE DRUMS SUPERFUND SITE.

At the time of this publication, the drum and waste debris still remain staged in Jefferson Memorial Forest. The Jefferson Memorial Forest Master Plan makes no mention of the drum site, and there are no current active cleanup efforts underway.

ACTION INTEGRITY TRANSPARENCY



2023, S. Satterly

THANK YOU!

StoryMap by Sam Satterly:

https://storymaps.arcgis.com/stories/d9

14bd376b82442780ccd4064bc31078



Inside Climate News Article: https://insideclimatenews.org/news/03042
024/louisville-gully-of-the-drums-hazardous-waste/



OTHER EVENTS OF INTEREST

Association for Advancing Participatory Science! Kentuckiana Meeting

Who: Researchers, governmental officials, teachers, students, and anyone who likes to participate in community-based science What: A one-day meeting with keynote speakers (Drs. Luz Huntington-Moskos from UofL's CIEHS and Chris Lorentz from Thomas More's Field Biology Station), poster session, and facilitated discussions

When: 9-4p on Thursday, April 18

Where: The Urban Design Studio in downtown Louisville

Details: register here (by April 7!) and website here

Volunteers needed. Seeking two people to assist with day of logistics on April 18! Contact Lauren Anderson: lauren.anderson@louisville.edu



FAMILY FUN MATH EXPLOSION JUNE 22, 2024!

NEEDS 100 volunteers.

Both participants and volunteers may register using the link below.

https://www.eventbrite.com/e/family-fun-math-explosion-tickets-865213957237?fbclid=lwAR2-oqxTC0gfR0oN2zr4GlJq6POt4GvquaTcwjmJFsRan1O6HfqGszXsaag aem Aa3yqlG5fDNwBO9eZM473m6f7CZX3Pbv7abQ WvRHx2f8xdRjcBLv0zzwA WXL4WQcvjSg9BDrk-3dpGmfv1iKq

More info: info@wlmsp.org



WEST JEFFERSON COUNTY COMMUNITY TASK FORCE MONTHLY MEETINGS

Meets virtually every third Tuesday of the month from 5:30-7pm

https://global.gotomeeting.com/join/117 194797

Contact: Arnita Gadson (502) 645-3588

wjcctf.lou@gmail.com



REMINDERS FROM UL SUPERFUND RESEARCH CENTER



 We are looking for new members for our coordinating committee and community advisory board. If you or someone you know is interested email those recommendations to lauren.heberle@louisville.edu

REMINDERS

• Please fill out our survey regarding today's event at https:// https://forms.gle/JsQ7f34gcr8EA9vs8





 Meeting Documents are available here: https://drive.google.com/drive/folders/17FpTk ziB7nuU9FfRius1FXnCeWRF2KcT?usp=sharing



THANK YOU FOR JOINING US TODAY!

Contacts: Lauren.Heberle@louisville.edu and Khushi.Pola@louisvilledu

